
E T H O S U R B A N

Planning Proposal

8 Princess Street, Brighton-Le-Sands Rezoning from SP3 Tourist to B4 Mixed Use

Submitted to Bayside Council On behalf of Lumex Property Group Pty Ltd

09 April 2018 | 17060



CONTACT					
James McBride	Principle	JMcBride@ethosurban.com	02 9409 4954		
Reproduction of this document of	r any part thereof is not permitted without prio	r written permission of Ethos Urban Pty Ltd.			
This document has been prepared by:		This document has been reviewed b	This document has been reviewed by:		
Fur just		the			
Jo Zhu & James McBride	26/03/2018	Ben Craig	26/03/2018		
	r any part thereof is not permitted without writt viewed in accordance with that system. If the		n operates under a Quality Management System. This		
VERSION NO.	DATE OF ISSUE	REVISION BY	APPROVED BY		
		Ethos Urban Pty Ltd ABN 13 615 087 931. www.ethosurban.com 173 Sussex Street, Sydney NSW 2000 t 61 2 9956 6952			

1.0	Introduction	3
1.1	The Site	3
1.2	Background	3
1.3	Description of the Planning Proposal	4
1.4	Rationale for the Proposal	4
2.0	Objectives or Intended Outcomes	5
3.0	Explanation of Changes	5
4.0	Justification	6
4.1	Need for the planning proposal	6
4.2	Relationship to Strategic Planning Framework	7
4.3	Environmental, social and economic impact	11
4.4	State and Commonwealth interests	17
5.0	Community Consultation	17
6.0	Project Timeline	18

6.0 **Project Timeline**

Figures

Figure 1	Site Location	3
Figure 2	Existing Zoning Map	5
Figure 3	Proposed Zoning Map	6
Figure 4	Anticipated Apartment Layout	12

Tables

Table Caption Proposal's consistency with the goals of A Plan for Growing Sydney	7
Table Caption Proposal's consistency with Our	
Greater Sydney 2056	7
Proposal's consistency with the relevant priorities	
and actions of the Eastern City District Plan	8
Proposal's consistency with the outcomes of the	
Rockdale City Community Strategic Plan	8
Table Caption Consistency with SEPPs	9
Consistency with applicable Ministerial Directions	10
Assessment of the proposal's consistency with the	
objective of the ADG	12
Table Caption Approximate project timeline	18
	of A Plan for Growing Sydney Table Caption Proposal's consistency with Our Greater Sydney 2056 Proposal's consistency with the relevant priorities and actions of the Eastern City District Plan Proposal's consistency with the outcomes of the Rockdale City Community Strategic Plan Table Caption Consistency with SEPPs Consistency with applicable Ministerial Directions Assessment of the proposal's consistency with the objective of the ADG

Appendices

- A. Indicative Architectural Drawings SJB
- B. Sales and Marketing Overview Letter Colliers
- C. Traffic Impact Assessment GTA
- D. Retail Tenancy Economic Assessment Essential Economics

1.0 Introduction

This Planning Proposal explains the intended effect of, and justification for, the proposed amendment to the *Rockdale Local Environmental Plan 2011* ('Rockdale LEP 2011'). It has been prepared in accordance with Section 3.33 of the *Environmental Planning and Assessment Act 1979* and the relevant Department of Planning and Environment guidelines, including 'A Guide to Preparing Local Environment Plans' and 'A Guide to Preparing Planning Proposals'.

1.1 The Site

The site to which this planning proposal relates is located at 8 Princess Street, Brighton-Le-Sands and is legally described as SP92060. The subject strata units located on the ground floor are Lot 70, Lot 4 and Lot 5 within SP92060. Figure 1 illustrates the subject site.



The Site

Figure 1 Site Location Source: Nearmap

1.2 Background

In 1988, development consent (DA175/87) was granted by Council for the construction of a 15-storey hotel – the Novotel Hotel Brighton Le Sands – at the Grand Parade, Brighton Le Sands. Thakral Holdings Limited is the current owner of the Novotel Hotel.

Recently in 2007, Thakral Holdings Limited purchased the vacant site (8-14 Princess Street, Brighton Le Sands) to the immediate west adjoining the Novotel.

Between early 2008 and early 2011, a series of meetings were held at Rockdale City Council to discuss a possible extension of the existing Novotel hotel onto the subject site. During this time, discussions were also held with the Department of Planning & Infrastructure (the Department) and Council regarding the proposed lodgement of a Part 3A Concept Plan for the refurbishment of the existing hotel and its extension onto the subject site. In January 2009, the proposed hotel expansion project was declared to be a project to which Part 3A of the EP&A Act applies, and the then Minister for Planning authorised the preparation of a Concept Plan.

As part of the comprehensive LEP process, the site was re-zoned from Residential 2(c) under the preceding Rockdale LEP 2000 to SP3 Tourist under the Rockdale LEP 2011, which would appear to be in response to the declaration of the Part 3A Concept Plan.

In June 2011, Thakral advised the Council that a hotel expansion onto the subject site would not be pursued for a range of commercial and strategic reasons outside the control of Thakral Holdings. Accordingly, Thakral Holdings pursued a 'shop top housing' development of the site and lodged a Development Application on 20 April 2012. During the course of the DA assessment, the current landowner, Lumex Property Group acquired the site.

The existing development at the site, being a shop top housing building, was approved by (the former) Rockdale City Council on 12 December 2012 as part of DA-2012/325. A shop top housing building was proposed under DA-2012/325 as a result of the prohibition of residential flat buildings within the SP3 Tourist zone which applies to the site.

DA-2012/325 provided consent for the construction and use of a 9-storey mixed-use development comprising three (3) non-residential tenancies, 67 residential units and basement parking for 71 vehicles. The building was completed and occupied in September 2015.

1.3 Description of the Planning Proposal

This planning proposal seeks to amend the zoning of land at 8 Princess Street, Brighton-Le-Sands (legally known as SP 92060) from SP3 Tourist to B4 Mixed Use in the Land Zoning Map of the Rockdale LEP 2011.

No amendment to the existing building height or floor space ratio development standards is proposed.

1.4 Rationale for the Proposal

The rationale for this planning proposal is that the site is currently being underutilised and is not contributing to the amenity of Brighton-Le-Sands. The landowner has actively marketed the three ground level tenancies for either leasing or sale through a national specialist commercial real estate agent, Cushman and Wakefield and thereafter engaging Colliers and LJ Hooker to extend the campaign. During the past 2.5 years since its completion, no reasonable offers were received for the purchase or leasing of the space. A letter providing an overview of the sales and marketing campaign is provided at **Appendix B**.

Shortly after construction of the exiting building in September 2015, the non-residential tenancies were advertised for lease or sale through a comprehensive marketing campaign involving:

- online listings on Real Commercial;
- listings within the Sydney Morning Herald and the St George and Sutherland Shire Leader newspapers;
- notifications of an e-flyer within a national database for commercial real estate agents; and
- onsite sign boards.

The three tenancies are subdivided into separate titles, each with a regular and highly usable shape. The tenancies were marketed as 'empty shells' (i.e. no fit out), allowing for flexibility in their final use. Furthermore, the design of each tenancy was maximised for retail exposure, with floor to ceiling glazing towards Princess Street. Building upgrades were also completed for a 1,000 Litre Grease arrestor and mechanical exhaust, allowing for reduced fit out costs for food and beverage operators utilising the spaces.

Despite the above and an asking rent reduction, interest in the tenancies was still limited, as outlined in the letter provided at **Appendix B**. Colliers note the following key factors contributing to the lack of commercial interest:

- a lack of foot traffic along Princess Street;
- reduced critical mass of other retail operations immediately surrounding the site;
- potential conflict of non-residential and residential uses, particularly in regard to noise and hours of operation; and
- a shortage of customer parking (particularly on weekends) in the surrounding street network.

Given the long term vacancy status of the site, Essential Economics were engaged to undertake an independent market appraisal of the ground floor retail/commercial space to determine its future financial viability (attached in **Appendix D**). The report finds that the subject site has below-average attributes for the operation of successful ground-floor retailing based on 12 commonly applied locational assessment criteria. The assessment result also confirms that the poor locational attributes of the site is one of the key reasons for a lack of interest.

In light of the above, this planning proposal is necessary to facilitate the conversion of the non-residential tenancies to residential apartments. All reasonable efforts have been exhausted to secure the occupation of these tenancies for commercial purposes, therefore it is considered necessary to allow for an alternative use which is in demand and will allow for the ground level to contribute to the streetscape and activity in the locality.

It is noted that the conversion of the ground floor commercial tenancies to residential apartments will be subject to a subsequent Development Application.

2.0 Objectives or Intended Outcomes

The key objective and intended outcome of the planning proposal is to amend the *Rockdale LEP 2011* to enable the infill redevelopment of three vacant non-residential tenancies at the subject site. The infill of these three non-residential tenancies will allow for the delivery of two residential apartments.

The broader objectives of this planning proposal are to:

- Amend the zoning of the land from SP3 Tourist to B4 Mixed Use to in order to permit residential uses on the ground floor;
- Enhance the degree to which the existing building integrates with the immediate surrounds, which
 predominantly consists of residential uses;
- Provide a comparatively enhanced level of street front activation and urban design outcome through the
 occupation of the lower levels of the building; and
- Establish additional opportunities for housing within the Brighton-Le-Sands centre, in turn offering residents the
 opportunity to live within immediate access to key services, amenities, and infrastructure within walking
 distance.

3.0 Explanation of Changes

The proposed outcome, as outlined at **Section 2.0**, will be achieved by amending Sheet LZN_004 Land Zoning Map of Rockdale LEP 2011 as follows:



Figure 2 Existing Zoning Map Source: Rockdale LEP 2011

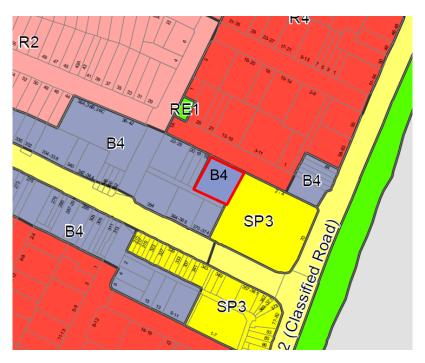


Figure 3 Proposed Zoning Map Source: Ethos Urban

4.0 Justification

4.1 Need for the planning proposal

4.1.1 Is the planning proposal a result of any strategic study or report?

This planning proposal is not in direct response to any strategic study or report, but more broadly implements the goals and aspirations of the adopted metropolitan and district strategic plans. The relationship of the proposal with the relevant strategic planning documents is addressed in Section 4.2 below.

The need for the planning proposal has mainly arisen from a lack of interest in the non-residential tenancies and the long-term vacancies (2.5 years), given a number of constraints. As such, it is more appropriate to rezone the site to B4 Mixed Use to allow for residential flat buildings given the prolonged vacancy of the ground floor commercial tenancies.

The future provision of residential uses on the ground level in lieu of the non-residential tenancies will also result in an improvement to the contribution of the building in the streetscape, particularly given the vacant nature of the current tenancies. Currently, the vacant tenancies present a blank response to the street, being empty shells with no visual interest or activity provided. The future envisaged residential apartments will enable a level of activation to the ground level and will ensure that the presentation of the building is purposeful rather than vacant tenancies.

4.1.2 Is the planning proposal the best means of achieving the objectives or intended outcomes, or is there a better way?

The planning proposal is the most appropriate means of achieving the objectives and intended outcomes outlined at Section 2.0. Currently, the zoning of the site does not permit residential flat buildings, meaning that ground level tenancies within the existing building are required to be utilised for non-residential uses. As such, there is a clear need for an amendment to the current permissible uses on the site to permit the conversion of the ground level non-residential tenancies to residential apartments.

The planning proposal will amend the zoning of the site from SP3 Tourist zone to a B4 Mixed Use zoning in order to permit 'residential flat buildings' on the site. The proposed rezoning will respond to the underlying commercial zone of the Brighton-Le-Sands Town Centre and will be commensurate with uses foreshadowed in the zone.

An alternative to the amendment sought with the planning proposal would be to amend Schedule 1 'Additional permitted uses' to insert "residential flat buildings" as a permissible use on the land without amending the existing SP3 Tourist zone. This alternative would not provide a desirable outcome for the site as it will create an unnecessary provision in the LEP and is not reflective of the underlying objective of the SP3 zone which is to promote tourist related uses. It is noted that given the recent re-development of the site, it is considered that the SP3 Tourist zoning of the site is effectively redundant.

Overall, the amendment to the zoning of the site pursuant to the Rockdale LEP 2011 is the most efficient and time effective approach to meet the intended outcomes of the planning proposal.

4.2 Relationship to Strategic Planning Framework

4.2.1 Is the planning proposal consistent with the objectives and actions contained within the applicable regional, sub-regional or district plan or strategy (including any exhibited draft plans or strategies)?

The planning proposal is consistent with the objectives and actions of the relevant regional, sub-regional or district strategic plans as set out below.

A Plan for Growing Sydney

The proposed amendment to the Rockdale LEP 2011 is consistent with the goals outlined under A Plan for Growing Sydney as discussed in **Table 1** below.

Goal	Comment
GOAL 1: A competitive economy with world-class services and transport	The planning proposal will not affect the achievement of a competitive economy with world-class services and transport. The subject tenancies have been marketed for over 2.5 years for leasing or sale without any success. As such, it is evident that the commercial/retail tenancies do not contribute to a competitive economy in their current form. These tenancies are expected to contribute to the economy when converted to residential apartments.
GOAL 2: A city of housing choice, with homes that meet our needs and lifestyles	The proposed amendment of the Rockdale LEP 2011 will facilitate additional housing within the locality.
GOAL 3: A great place to live with communities that are strong, healthy and well connected	The planning proposal will facilitate the improvement of the current building, allowing for the replacement of vacant non-residential tenancies with residential apartments. These new apartments will enhance the streetscape and increase community members, offering opportunities for a strengthened sense of community.
GOAL 4: A sustainable and resilient city that protects the natural environment and has a balanced approach to the use of land and resources	The proposal will facilitate the conversion of vacant non-residential tenancies to residential apartments, ensuring that the land is utilised to its full potential and housing is consolidated in a location with close proximity to existing services, facilities and infrastructure.

Table 1 Table Caption Proposal's consistency with the goals of A Plan for Growing Sydney

Greater Sydney Region Plan - Vision to 2056

The Greater Sydney Commission (GSC) has published a finalised new Greater Sydney Region Plan titled *Our Greater Sydney 2056 A metropolis of three cities*, aligns the metropolitan plan for the Greater Sydney with the more targeted district plans. The planning proposal is consistent with the Directions of *Our Greater Sydney 2056* as set out in **Table 2** below.

Table 2Table Caption Proposal's consistency with Our Greater Sydney 2056	Table 2	Table Caption Pro	posal's consistency	with Our Greater	Sydney 2056
--	---------	-------------------	---------------------	------------------	-------------

Priority	Comment
A city for people Celebrating diversity and putting people at the heart of planning	The planning proposal will accommodate the growing population of Sydney and contribute to a healthy resilient community.
Housing the city Giving people housing choices	The additional residential apartments facilitated through the planning proposal will accommodate new residents, contributing to the housing target of the Eastern City.

Priority	Comment
A city of great places Designing places for people	The planning proposal will increase capacity for residential development and will improve viability and sustainability of the place, while enhancing the street interface.
A well-connected city Developing a more accessible and walkable city	The site is located in an identified local centre with close proximity to Kogarah Health and Education Precinct and Bayside West Precincts urban renewal area. The proposal will allow for additional housing in a well located area to support the local centre and contribute to a more accessible and walkable city.

Eastern City District Plan

The proposed amendment to the Rockdale LEP 2011 is consistent with the priorities and actions for the eastern city outlined within the adopted Eastern City District Plan. The proposal's consistency with the relevant priorities is set out in **Table 3** below.

Table 3 Propo	I's consistency with the relevant priorities and actions of the Eastern City District Plan
---------------	--

Priority	Comment
Planning Priority E5: Providing housing supply, choice and affordability with access to jobs and services	The planning proposal will allow for future residential apartments in an accessible location with access to jobs and services. These apartments will contribute to housing target, choice and diversity in the locality.
Planning Priority E6: Creating and renewing great places and local centres, and respecting the District's heritage	The additional residential apartments facilitated through the planning proposal will provide a unique housing proposition, being courtyard apartments accessed directly from the street in a local centre. These apartments will provide diversity to the building and more broadly contributing to greater choice in the housing market.
Planning Priority E10: Delivering integrated land use and transport planning and a 30-minute city	The planning proposal will support the principle of integrating land use and transport by facilitating the provision of residential apartments in close proximity to existing facilities and services, allowing residents to live within 30 minutes of existing infrastructure, facilities, services and employment.

4.2.2 Is the planning proposal consistent with the local council's Community Strategic Plan or other local strategic plan?

The planning proposal is consistent with the Rockdale City Community Strategic Plan. The Community Strategic Plan sets out the vision for the local area until 2025, establishing four key outcomes. **Table 4** sets out the consistency of the proposal with these outcomes and the relevant objective.

Table 4	Proposal's consistency	y with the outcomes	of the Rockdale C	ity Community	/ Strategic Plan

Outcome	Comment
Outcome 1 – Rockdale is a welcoming and creative City with active, healthy and safe communities	The planning proposal will contribute to this outcome by facilitating residential apartments which will allow people to live in the Brighton-Le-Sands centre. The integration of new housing in this centre will allow people to live a healthy and active lifestyle.
Outcome 2 – Rockdale is a City with a high quality natural and built environment and valued heritage in liveable neighbourhoods. A City that is easy to get around and has good links and connections to other parts of Sydney and beyond.	The proposal will facilitate improvements to the existing building, being the enhancement and activation of the ground floor plate. This will ultimately contribute to the quality of the built environment.
Objective 2.2 Our City has a well managed and sustainable built environment, quality and diverse development with effective housing choice	The planning proposal will facilitate the conversion of non-residential tenancies into residential apartments, contributing to greater housing choice in the locality.
Outcome 3 – Rockdale is a City with a thriving economy that provides jobs for local people and opportunities for lifelong learning	The planning proposal seeks to permit the use of vacant non-residential tenancies for use as residential apartments. Ultimately, this will allow for a greater population in the locality, in turn enhancing the local economy.
Outcome 4 – Rockdale is a City with engaged communities, effective leadership and access to decision making.	The planning proposal will not affect the ability for effective leadership and access to decision making.

4.2.3 Is the planning proposal consistent with applicable State Environmental Planning Policies (SEPPs)?

The consistency of the planning proposal to applicable SEPPs is discussed in Table 5 below.

 Table 5
 Table Caption Consistency with SEPPs

 No.
 Title

 Consistency with

No.	Title	Consistency with planning proposal
1	Development Standards	Not applicable as per Clause 1.9 of the Rockdale LEP 2011.
14	Coastal Wetlands Not applicable	
19	Bushland in Urban Areas	Not applicable
21	Caravan Parks	Not applicable
26	Littoral Rainforests	Not applicable
30	Intensive Aquaculture	Not applicable
33	Hazardous and Offensive Development	Not applicable
36	Manufactured Home Estates	Not applicable
44	Koala Habitat Protection	Not applicable
47	Moore Park Showground	Not applicable
50	Canal Estate Development	Not applicable
52	Farm Dams and Other Works in Land and Water Management Plan Areas	Not applicable
55	Remediation of Land	The site was deemed suitable for residential uses under DA- 2012/325. The findings of this original assessment are considered to remain valid.
62	Sustainable Aquaculture	Not applicable
64	Advertising and Signage	Not applicable
65	Design Quality of Residential Apartment Development	Consistency with the principles of SEPP 65 and accompanying Apartment Design Guide will be further demonstrated in a future development application for the change of use. A high level overview of the proposals consistency with these matters and residential amenity more generally is set out in Section 4.3.2 below.
70	Affordable Housing (Revised Schemes)	Not applicable
71	Coastal Protection	Not applicable
-	(Affordable Rental Housing) 2009	Not applicable
-	(Building Sustainability Index: BASIX) 2004	Detailed compliance with SEPP (BASIX) will be demonstrated in a future separate development application for the change of use facilitated by this planning proposal.
-	(Exempt and Complying Development Codes) 2008	SEPP (Exempt and Complying Development Codes) 2008 may apply to the future development, however is not relevant to this planning proposal.
-	(Housing for Seniors or People with a Disability) 2004	Not applicable
-	(Infrastructure) 2007	Not applicable
-	(Kosciuszko National Park Alpine Resorts) 2007	Not applicable
-	(Kurnell Peninsula) 1989	Not applicable
-	(Mining, Petroleum Production and Extractive Industries) 2007	Not applicable
-	(Miscellaneous Consent Provisions) 2007	Not applicable
-	(Penrith Lakes Scheme) 1989	Not applicable
-	(Rural Lands) 2008	Not applicable
-	(State and Regional Development) 2011	Not applicable

No.	Title	Consistency with planning proposal
-	(State Significant Precincts) 2005	Not applicable
-	(Sydney Drinking Water Catchment) 2011	Not applicable
-	(Sydney Region Growth Centres) 2006	Not applicable
-	(Three Ports) 2013	Not applicable
-	(Urban Renewal) 2010	Not applicable
-	(Western Sydney Employment Area) 2009	Not applicable
-	(Western Sydney Parklands) 2009	Not applicable

4.2.4 Is the planning proposal consistent with applicable Ministerial Directions (s. 9.1 directions)?

The consistency of the planning proposal to the relevant Ministerial Directions for Local Environmental Plans under Section 9.1 of the *Environmental Planning and Assessment Act* 1979 is discussed in **Table 6** below.

 Table 6
 Consistency with applicable Ministerial Directions

No.	Title	Consistency with planning proposal
1. Emp	loyment and Resources	
1.1	Business and Industrial Zones	The planning proposal seeks to amend the zoning of the site from SP3 Tourist zone to B4 Mixed use under the Rockdale LEP 2011. This amendment will permit residential flat buildings on the site and will encourage greater variety and choice of housing types close to facilities and services.
1.2	Rural Zones	Not applicable
1.3	Mining, Petroleum Production & Extractive Industries	Not applicable
1.4	Oyster Aquaculture	Not applicable
1.5	Rural Lands	Not applicable
2. Envi	ronment and Heritage	
2.1	Environmental Protection Zones	Not applicable
2.2	Coastal Protection	Not applicable
2.3	Heritage Conservation	Not applicable
2.4	Recreation Vehicle Areas	Not applicable
3. Hous	sing, Infrastructure and Urban Development	
3.1	Residential Zones	The planning proposal seeks to amend the zoning of the site from SP3 Tourist zone to B4 Mixed use under the Rockdale LEP 2011. This amendment will permit residential flat buildings on the site and will encourage greater variety and choice of housing types close to facilities and services.
3.2	Caravan Parks and Manufactured Home Estates	Not applicable
3.3	Home Occupations	Not applicable
3.4	Integrating land use and Transport	The planning proposal will support the principle of integrating land use and transport by facilitating the provision of residential apartments in close proximity to existing facilities and services.
3.5	Development near Licensed Aerodromes	Not applicable
3.6	Shooting ranges	Not applicable
4. Haza	rd and Risk	
4.1	Acid Sulfate Soils	Not applicable
4.2	Mine Subsidence and Unstable Land	Not applicable
4.3	Flood Prone Land	Not applicable

No.	Title	Consistency with planning proposal		
4.4	Planning for Bushfire Protection	Not applicable		
5. Regi	onal Planning			
5.1	Implementation of Regional Strategies	The planning proposal is of minor significance in terms of regional planning and is consistent with the objectives of the adopted Greater Sydney Region Plan and Sydney Eastern District Plan.		
5.2	Sydney Drinking Water Catchments	Not applicable		
5.3	Farmland of State and Regional Significance on the NSW Far North Coast	Not applicable		
5.4	Commercial and Retail Development along the Pacific Highway, North Coast	Not applicable		
5.5	Development on the vicinity of Ellalong	(Revoked)		
5.6	Sydney to Canberra Corridor	(Revoked)		
5.7	Central Coast	(Revoked)		
5.8	Second Sydney Airport: Badgerys Creek	Not applicable		
5.9	North West Rail Link Corridor Strategy	Not applicable		
6. Loca	I Plan Making			
6.1	Approval and Referral Requirements	The planning proposal does not relate to matters which are likely to require the referral or approval from a public authority.		
6.2	Reserving land for Public Purposes	Not applicable		
6.3	Site Specific Provisions	The planning proposal seeks to amend the site zoning on the zoning map and will not involve amendments to any site-specific clause. Further, no amendments are proposed to the existing development standards for the site.		
7. Metro	opolitan Planning	-		
7.1	Implementation of A Plan for Growing Sydney	The planning proposal is of minor significance in terms of metropolitan planning and supports the goals of A Metropolis of Three Cities.		
7.2	Implementation of Greater Macarthur Land Release Investigation	Not applicable		
7.3	Parramatta Road Corridor Urban Transformation Strategy	Not applicable		
7.4	Implementation of North West Priority Growth Area Land Use and Infrastructure Implementation Plan	Not applicable		
7.5	Implementation of Greater Parramatta Priority Growth Area Interim Land Use and Infrastructure Implementation Plan	Not applicable		
7.6	Implementation of Wilton Priority Growth Area Interim Land Use and Infrastructure Implementation Plan	Not applicable		
7.7	Implementation of Glenfield to Macarthur Urban Renewal Corridor	Not applicable		

4.3 Environmental, social and economic impact

4.3.1 Is there any likelihood that critical habitat or threatened species, populations or ecological communities, or their habitats, will be adversely affected as a result of the proposal?

The planning proposal will not result in any impact on critical habitat or threatened species, populations or ecological communities, or their habitats, given the site's urban location.

4.3.2 Are there any other likely environmental effects as a result of the planning proposal and how are they proposed to be managed?

It is not anticipated that there will be any significant environmental effects as a result of the planning proposal. Potential environmental effects requiring further consideration are addressed below.

Residential Amenity

The planning proposal will facilitate the future conversion of three commercial tenancies to potentially two residential apartments subject to a separate Development Application. The residential amenity of these apartments in accordance with SEPP 65 and the Apartment Design Guide has been considered.

Figure 2 illustrates the potential layout of two apartments prepared by SJB Architects. The configuration will allow for 1 x one bedroom unit and 1 x two bedroom unit. The indicative layout demonstrates that each unit will achieve natural light and will be afforded a functional floor layout with direct access to a private courtyard.

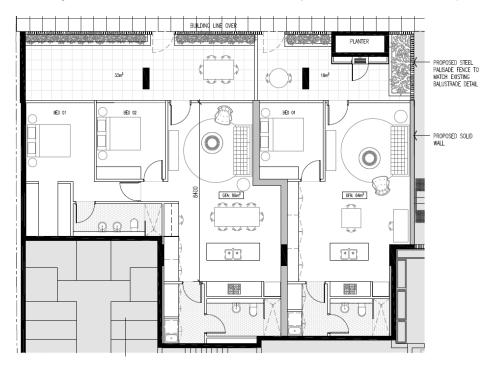


Figure 4 Anticipated Apartment Layout

Source: SJB Architects

SJB has designed the anticipated layouts in reference to the nine principles of *State Environmental Planning Policy No* 65—*Design Quality of Residential Apartment Development* (SEPP 65) and the accompanying Apartment Design Guide ('the ADG'). **Table 7** outlines the consistency of the proposal with the design criteria of the ADG.

Table 7 Assessment of the proposal's consistency with the objective of the ADG

Design Criteria	Proposal
Part 3 Siting the Development	
3D Communal and Public Open Space	
<u>Objective</u> An adequate area of communal open space is provided to enhance residential amenity and to provide opportunities for landscaping	×
Design Criteria Communal open space has a minimum area equal to 25% of the site	V
Developments achieve a minimum of 50% direct sunlight to the principal usable part of the communal open space for a minimum of 2 hours between 9 am and 3 pm on 21 June (mid-winter).	 ✓ (Refer to Shadow Diagrams at Attachment A)

Design Criteria				Proposal
3E Deep Soil Zones				
<u>Objective</u> Deep soil zones provide improve residential amer			support healthy plant and tree growth. They ater and air quality.	✓
<u>Design Criteria</u> Deep soil zones are to m	neet the following r	minimum requirer	nents:	✓
			7	
Site Area	Min. Dimensions	Deep Soil Zone*		
Site Area Less than 650m ²	Min. Dimensions -	Deep Soil Zone*	-	
	Min. Dimensions - 3m	Deep Soil Zone*		
Less than 650m ²	- 3m	Deep Soil Zone*		

3F Visual Privacy				
<u>Objective</u> Adequate building separation distances are shared equitably between neighbouring sites, to achieve reasonable levels of external and internal visual privacy. <u>Design Criteria</u> Separation between windows and balconies is provided to ensure visual privacy is achieved. Minimum required separation distances from buildings to the side and rear boundaries are as follows:				
Up to 12m (4 storeys)	6m	3m		
Up to 25m (5-8 storeys)	9m	4.5m		
		1	1	1

3K Bicycle and Car Parking

<u>Objective</u> Car Parking is provided based on proximity to public transport in metropolitan Sydney and centres in regional areas	✓
Design Criteria	✓
For development in the following locations:	
on sites that are within 800 metres of a railway station or light rail stop in the Sydney Metropolitan Area;	
or on land zoned, and sites within 400 metres of land zoned, B3 Commercial Core, B4 Mixed Use or equivalent in a nominated regional centre	
The minimum car parking requirement for residents and visitors is set out in the Guide to Traffic Generating Developments, or the car parking requirement prescribed by the relevant council, whichever is less.	
The car parking needs for a development must be provided off street.	
Part 4 Designing the Buildings	
4A Solar and Daylight access	

4A Solar and Daylight access	
Objective	 ✓
To optimise the number of apartments receiving sunlight to habitable rooms, primary windows and private open space	
Design Criteria	✓ (76% overall)

Т

3F Visual Privacy	
Living rooms and private open spaces of at least 70% of apartments in a building receive a minimum of 2 hours direct sunlight between 9 am and 3 pm at mid-winter in the Sydney Metropolitan Area and in the Newcastle and Wollongong local government areas.	
A maximum of 15% of apartments in a building receive no direct sunlight between 9 am and 3 pm at mid-winter.	\checkmark
4B Natural Ventilation	
<u>Objective</u> The number of apartments with natural cross ventilation is maximised to create a comfortable indoor environment for residents	✓
Design Criteria	\checkmark

 Apartments at ten storeys or greater are deemed to be cross ventilated only if any enclosure of the balconies at these levels allows adequate natural ventilation and cannot be fully enclosed.
 Verall depth of a cross-over or cross-through apartment does not exceed 18m, measured glass line to glass line.
 N/A

(76%)

At least 60% of apartments are naturally cross ventilated in the first nine storeys of the building.

4C Ceiling Height				
<u>Objective</u> Ceiling height achie	eves sufficient natural ventilation and day	light access	✓	
Design Criteria Measured from finis	shed floor level to finished ceiling level, n	ninimum ceiling heights are:	~	
Habitable rooms	2.7m			
Non-habitable	2.4m			
For 2 storey apartments	2.7m for main living area floor 2.4m for second floor, where its area does not exceed 50% of the apartment area			
Attic spaces	1.8m at edge of room with a 30 degree minimum ceiling slope			

4D Apartment Size and Layout

Objective ~ The layout of rooms within an apartment is functional, well organised and provides a high standard of amenity 1 Design Criteria Apartments are required to have the following minimum internal areas: Apartment Type Minimum internal area Studio 35m² 50m² 1 bedroom 2 bedroom 70m² 3 bedroom 90m² The minimum internal areas include only one bathroom. Additional bathrooms increase the minimum internal area by 5m² each. Every habitable room must have a window in an external wall with a total minimum glass area of not √ less than 10% of the floor area of the room. Daylight and air may not be borrowed from other rooms. √ <u>Objective</u> Environmental performance of the apartment is maximised

<u>Design Criteria</u>			Further discussion
Habitable room depths a	provided below.		
n open plan layouts (wh depth is 8m from a wind	Further discussion provided below.		
<u>Objective</u> Apartment layouts are d	esigned to accommodat	e a variety of household activities and needs	~
<u>Design Criteria</u> Master bedrooms have a	a minimum area of 10m ²	² and other bedrooms 9m ² (excluding wardrobe space).	√
Bedrooms have a minim	um dimension of 3m (e)	cluding wardrobe space).	✓
Living rooms or combine 3.6m for studio and 1 be 4m for 2 and 3 bedroom	✓		
The width of cross-over apartment layouts.	or cross-through apartm	ents are at least 4m internally to avoid deep narrow	✓
4E Private Open Space	and Balconies		
<u>Objectives</u> Apartments provide app amenity	ropriately sized private o	open space and balconies to enhance residential	×
Design Criteria All apartments are requi	red to have primary balc	conies as follows:	~
Dwelling Type	Minimum Area	Minimum Internal area	
Studio apartment	4m²	-	
1 bedroom apartment	8m²	2m	
2 bedroom apartment	10m ²	2m	
3+ bedroom apartment	12m ²	2.4m	
The minimum balcony d	epth to be counted as co	ontributing to the balcony area is 1m.	
		or similar structure, a private open space is provided ea of 15m ² and a minimum depth of 3m.	~
4F Common Circulation	and Spaces		
<u>Objective</u> Common circulation spa	ces achieve good amen	ity and properly service the number of apartments	N/A
<u>Design Criteria</u> The maximum number c	f apartments off a circul	ation core on a single level is eight.	N/A
For buildings of 10 store	ys and over, the maxim	um number of apartments sharing a single lift is 40.	N/A
4G Storage			
<u>Objective</u> Adequate, well designed	I storage is provided in e	each apartment	✓
<u>Design Criteria</u> In addition to storage in	kitchens, bathrooms and	d bedrooms, the following storage is provided:	✓
Dwelling Type	Minimum Area		
Studio apartment	4m ²		
1 bedroom apartment	6m²		
2 bedroom apartment	8m²		
3+ bedroom apartment	10m ²		

At least 50% of the required storage is to be located within the apartment.

Apartment Depth

The two future residential apartments would be provided with a combined habitable living, dining and kitchen depth of 8.4m, marginally exceeding the 8m maximum depth recommended under Objective 4D-2 of the ADG.

Notwithstanding this minor variation, the future room depth is acceptable given the subject apartments will overall achieve a suitable level of residential amenity. The exceedance of 0.4m over the recommended depth is marginal and compliance would not result in a significant level of added amenity.

The internal area of each apartment has been designed to exceed minimum requirements, ensuring that a satisfactory degree of solar access and ventilation is achieved. Both apartments will also have access to a large private outdoor space which will promote surveillance of the street given its location on the ground plane.

It is also noted that the primary habitable areas within each apartment, including the living, dining and bedroom areas, have been located closest to the external face of the building to ensure a high level of solar access and daylight.

Traffic and Parking

A Traffic and Parking Assessment has been prepared by GTA Consultants ('GTA') and is provided at Appendix C.

With respect to the supply of car parking, GTA has determined that:

"...the proposed development changes [facilitated by this Planning Proposal] will not affect the overall parking provision of the approved DA when assessed against [Rockdale Development Control Plan] 2011 requirements'.

The Rockdale DCP 2011 stipulates that one parking space per one or two-bedroom apartment is required within a residential flat building. As the five (5) retail parking spaces approved under DA-2012/325 will no longer be required for retail use, these would be proposed to be converted for residential uses. Overall, no additional parking will be provided to the site. The planning proposal will also remain consistent with the currant arrangements for visitor parking.

Furthermore, GTA has determined that any impact on the surrounding road network as a result of this planning proposal would be negligible. Within the *Guide to Traffic Generating Developments*, the Roads and Maritime Service recognises that residential apartments generate less traffic than retail premises, therefore the traffic generation of the site would likely decrease.

4.3.3 How has the planning proposal adequately addressed any social and economic effects?

The proposed development will result in positive social and economic effects for the local area through the generation of local employment opportunities during construction and post-construction and through provision of additional housing stock.

The site currently accommodates three commercial tenancies on the ground level which have remained vacant since the completion of the development in September 2015. These ground floor retail/commercial tenancies have failed to attract market interest. In particular, Cushman and Wakefield, Colliers International and LJ Hooker Commercial are well-regarded and capable commercial agencies who have been unable to lease the tenancies over a period of 2.5 years, even after a reduced asking rent in response to the lack of interest.

In order to achieve a positive and sustainable outcome and in response to an unsuccessful market campaign, the landowner engaged Essential Economics to undertake an independent market appraisal of the ground floor retail/commercial space to assess the viability and likelihood of securing long term sustainable tenancies (refer to **Appendix D**).

The report finds that despite the design of the ground floor space is suitable to a range of potential tenants, the poor locational attributes of the site is the key reason for a lack of tenant interest based on the feedback. It analysed the site's location context, local provision of retail shops and services, local population and demographic characteristics, and its leasing program history. Essential Economics concludes that the subject site has *below-average attributes* for the operation of successful ground-floor retailing, which is confirmed by the following indications of the assessment result:

- A low desirability for potential tenants

- Poor locational attributes which may undermine the long-term trading success of any tenants which are attracted to the site
- A high 'vacancy risk' for the shop tenancies.

In particular, the subject site has very low ratings of 1.9 out of 5 to a set of 12 criteria commonly applied in locational advice for factors including:

- Competition (extensive competition already exists for food-based retailing on Bay Street)
- Pedestrian Traffic (the subject site has minimal levels of pedestrian traffic and no direct sight lines to highly trafficked areas)
- Visibility to Passing Traffic (low levels of vehicle traffic in Princess Street and complex access arrangements from The Grand Parade)
- Adjacencies (the adjacent Novotel provides very limited activity to the subject site, no other significant attractors are in the immediate vicinity with the exception of Coles which has no interface or sight line to the Blue Apartments)
- Critical mass/destinational appeal (the subject site is located a block north of Bay Street and derives no benefit from the activity levels and visitation generated from the Brighton-Le-Sands activity centre).

The conclusion is further supported by the demographics data of the suburb which is characterised by a slightly older than average population, with a high percentage of lone person households and below average medium individual income. Following the two and half years vacancy, it is evident that the long term financial viability of the ground floor retail/commercial tenancies is highly at risk

The planning proposal responds to the undesirable traits of the site with respect to facilitating commercial ground floor uses and will facilitate the conversion of these tenancies into residential apartments.

4.4 State and Commonwealth interests

4.4.1 Is there adequate public infrastructure for the planning proposal?

The proposal is intended to facilitate the delivery of two additional residential apartments within the existing building. This minimal increase in residential density is not expected to result in any significant strain on existing infrastructure such as local roads, public transport schools or the existing mixed use centre of Brighton-Le-Sands.

Any potential required amplification/upgrade of existing services will be further investigated in the separate planning application for the construction and use of the residential apartments.

4.4.2 What are the views of State and Commonwealth public authorities consulted in accordance with the Gateway determination?

Consultation has not yet occurred with any State and Commonwealth public authorities given the stage of the planning proposal. Any feedback provided with the Gateway determination will be taken into consideration and addressed in the final planning proposal.

5.0 Community Consultation

Community consultation will be undertaken in accordance with section 57 of the EP&A Act. This planning proposal will be publicly exhibited for at least 28 days following the LEP Gateway determination. It is expected that all exhibition material will be available on Council's website. Public notice of the public exhibition is expected to be given in local papers and on Council's website.

All submissions received during the exhibition period will be considered in the finalisation of the planning proposal.

6.0 Project Timeline

Table 8 Table Caption Approximate project timeline

Task	Timing
Date of Gateway determination	August 2018
Anticipated timeframe for the completion of required technical information	September 2018
Timeframe for government agency consultation (pre and post exhibition as required by Gateway determination)	November 2018
Commencement and completion dates for public exhibition period	September – October 2018
Dates for public hearing (if required)	N/A
Timeframe for consideration of submissions	November 2018 – January 2019
Timeframe for the consideration of a PP following exhibition	November 2018 – January 2019
Consideration of PP by Council (Council Meeting)	February 2019
Date of submission to the department to finalise the LEP	February 2019
Anticipated date RPA will make the plan (if delegated) or Anticipated date RPA will forward to the department for notification	March 2019
Anticipated publication date	March 2019